

THE UNIVERSITY OF ADELAIDE  
DEPARTMENT OF GEOLOGY AND MINERALOGY

GEOLOGY OF THE MT. CHAMBERS GORGE REGION,  
FLINDERS RANGES, SOUTH AUSTRALIA

Report on Geological Investigations  
Submitted in Partial Fulfilment of the  
Course Requirements of  
Honours Geology

by

Trevor J. Mount, B.Sc.

October, 1970 *l.*

*Read +  
Noted  
T.J.M.*

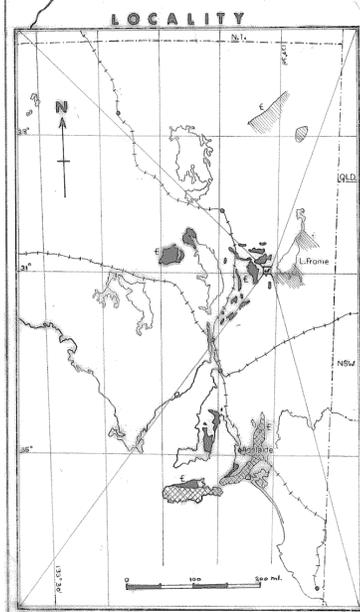
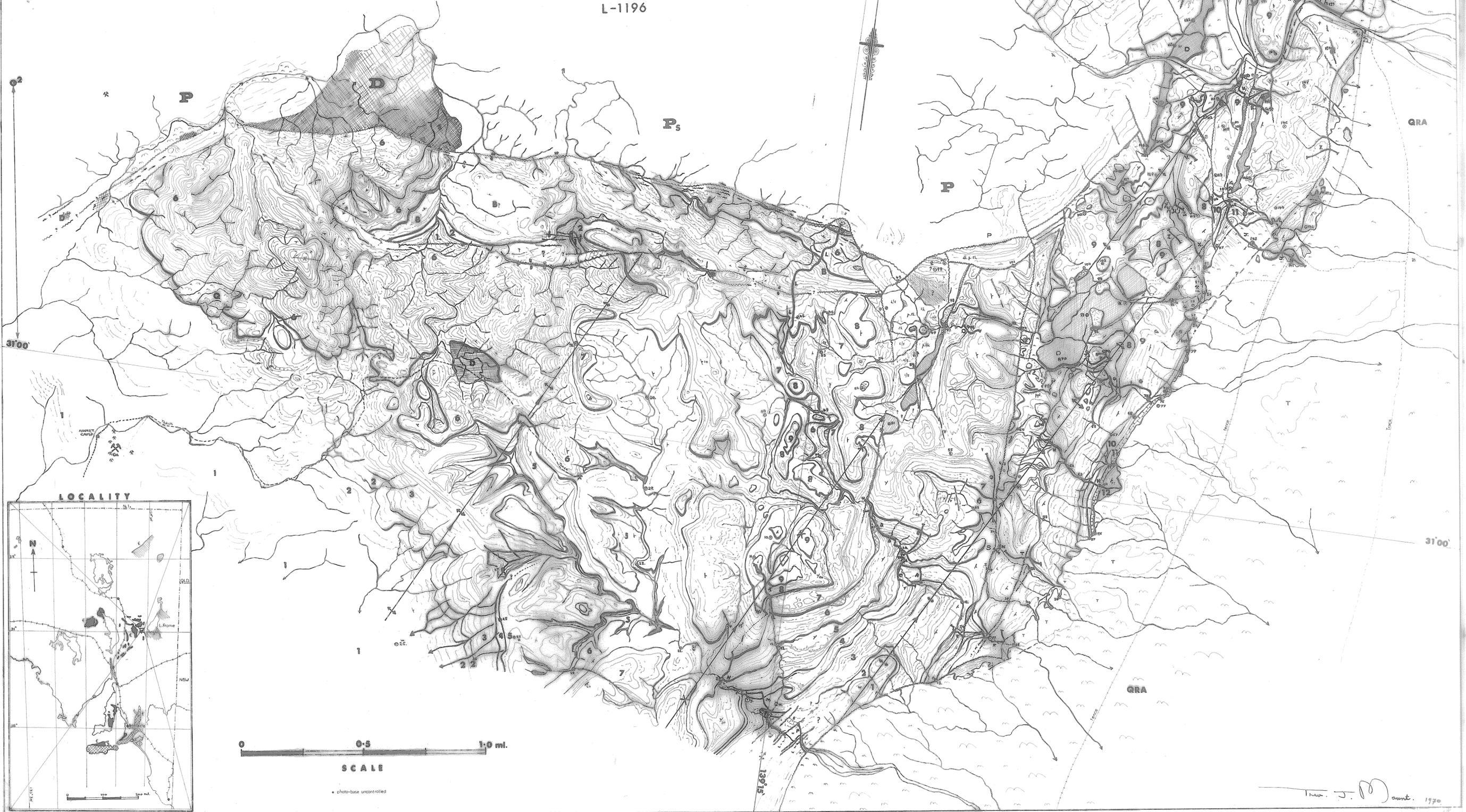
UNIVERSITY OF ADELAIDE  
DEPARTMENT OF GEOLOGY AND MINERALOGY

# M<sub>T</sub>. CHAMBERS GORGE

GEOLOGICAL SURVEY

JUNE 1970

L-1196

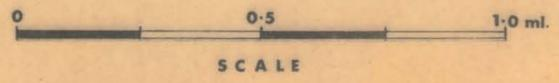
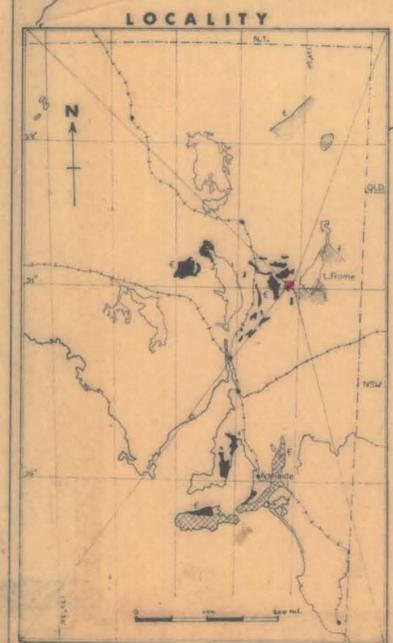
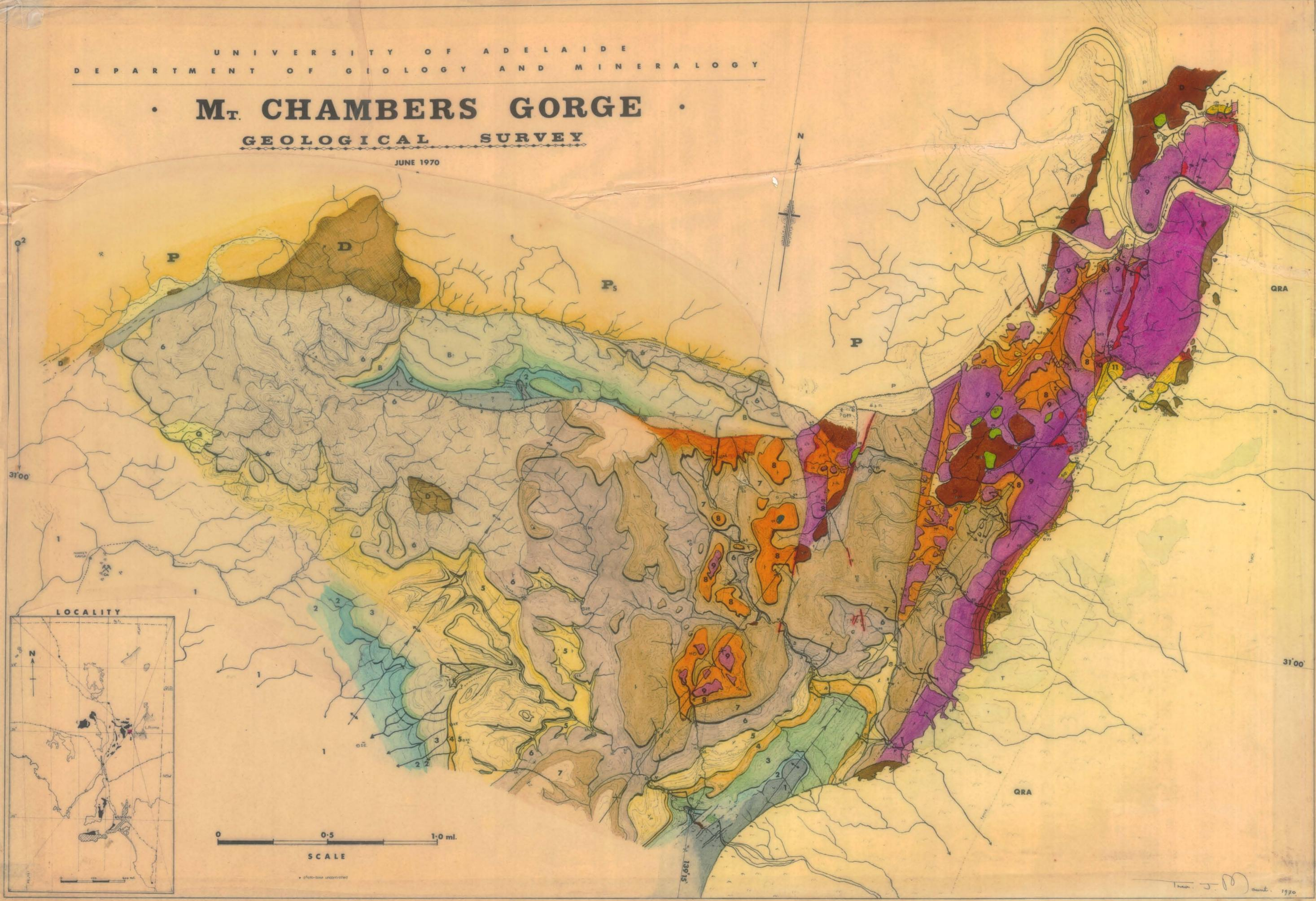


Drawn by J. P. [Signature] cont. 1970

# M<sub>T</sub>. CHAMBERS GORGE

## GEOLOGICAL SURVEY

JUNE 1970



• photo-base uncorrected

Thom J. M. and 1970



**Chambers Gorge**

**1**

**2**

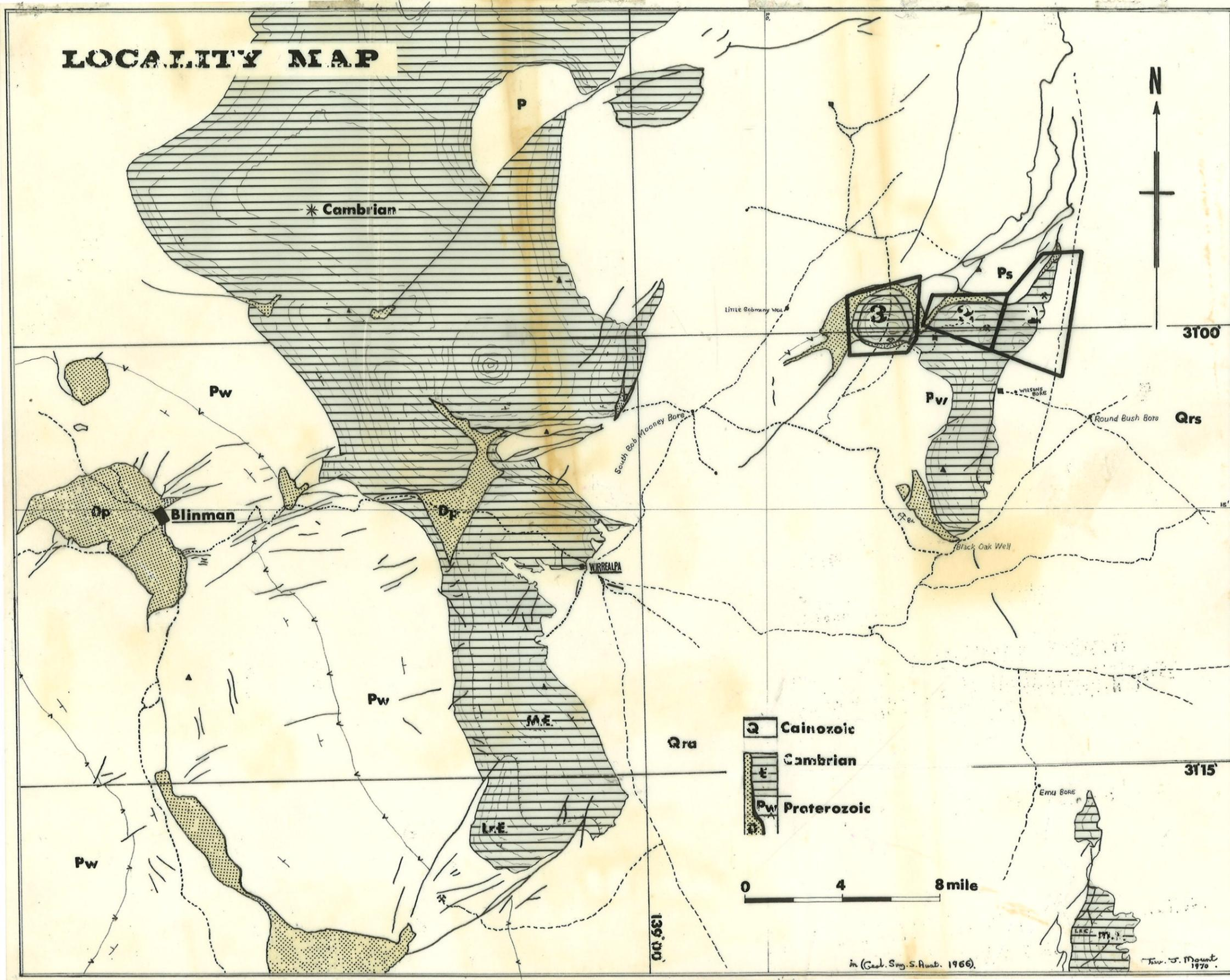








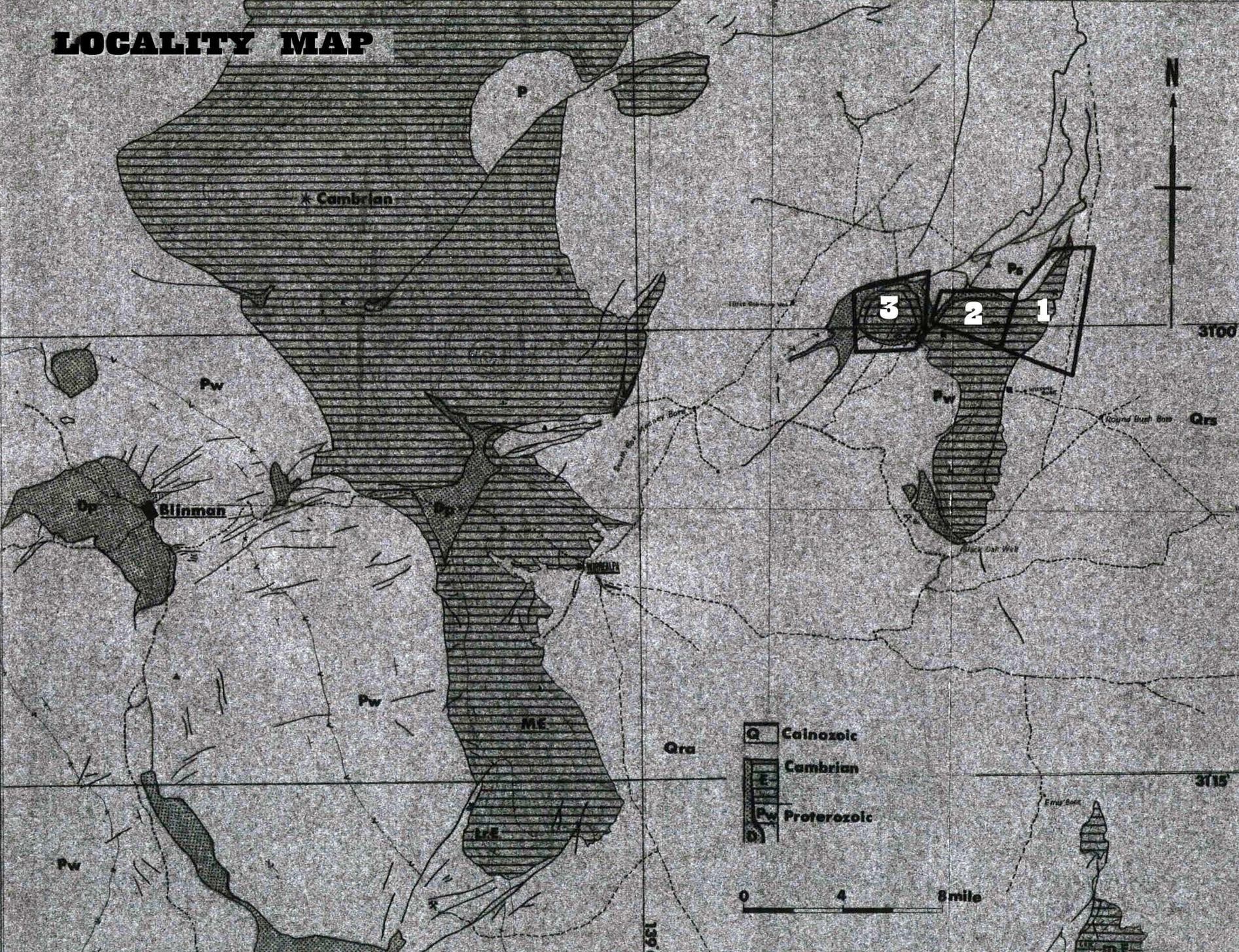
# LOCALITY MAP



in (Geol. Surv. S. Aust. 1966).

J. Mount 1970.

# LOCALITY MAP



\* Cambrian

Blinman

3  
2  
1

3100

3115

- Q Cenozoic
- C Cambrian
- Pw Proterozoic

0 4 8 mile

1390

Emu Bay